



Centre Lin Edge Line Lane Mark - - - --Proposed Pavement

# Southwest Strathcona County Functional Planning Study Township Road 512 (Range Road 234 – Range Road 233)

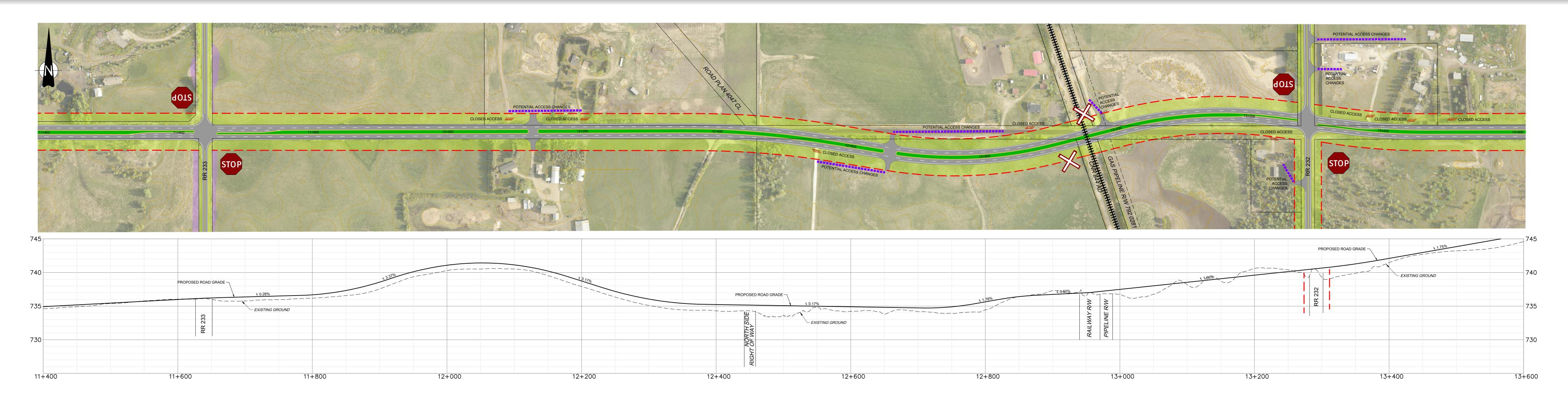
ne	
king Line	
Pavement	

Potential Backslope Encroachment Road Right-of-Way (Existing and Proposed) —— Existing Property Lines Proposed Right-of-Way Extents







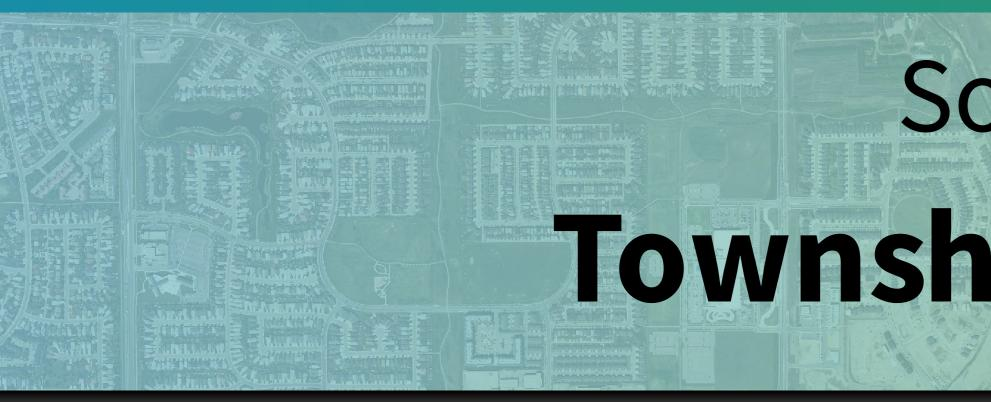


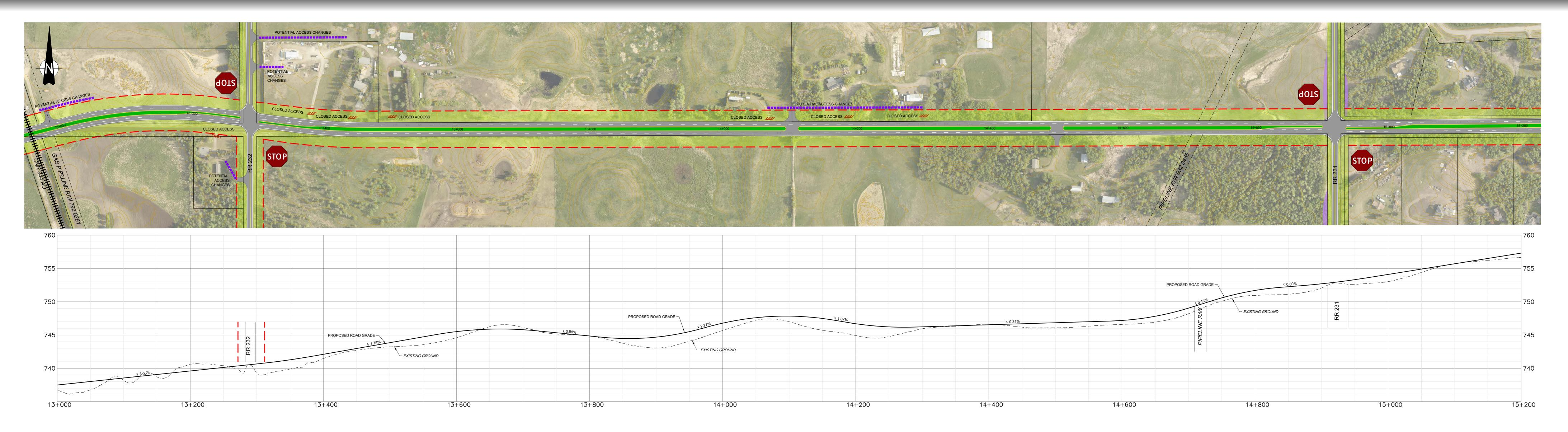


Potential Backslope Encroachment Centre Line Road Right-of-Way (Existing and Proposed) Edge Line Lane Marking Line **Existing Property Lines** Proposed Pavement Proposed Right-of-Way Extents

# Southwest Strathcona County Functional Planning Study Township Road 512 (Range Road 233 – Range Road 232)









Centre Line Edge Line – – – – Lane Marki Proposed I

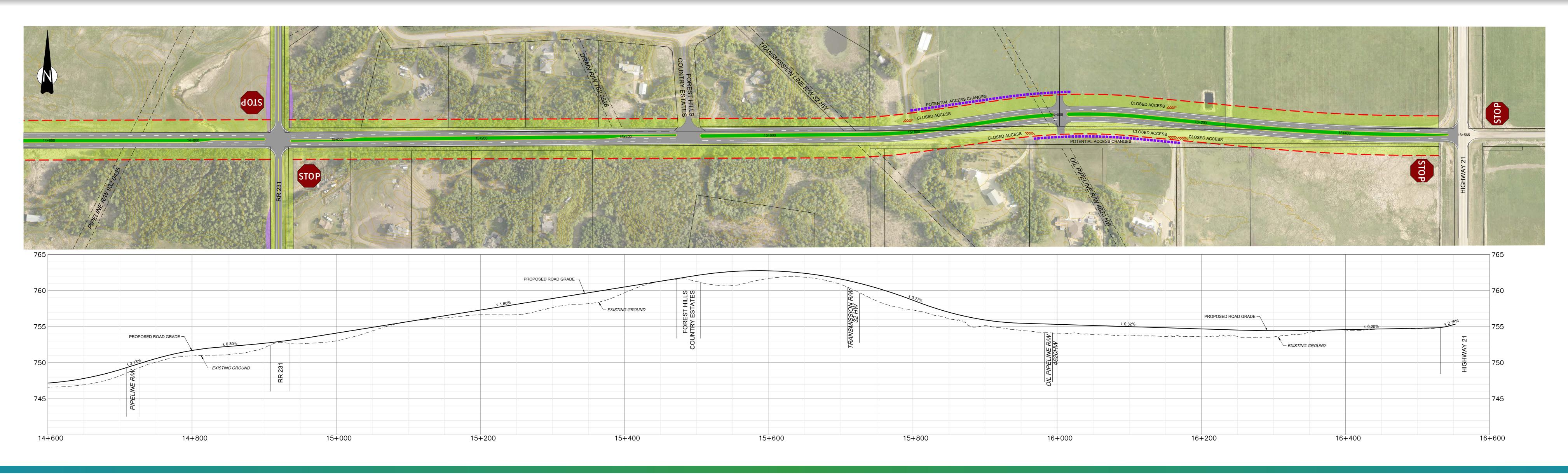
# Southwest Strathcona County Functional Planning Study Township Road 512 (Range Road 232 – Range Road 231)

е	Potential Backslope Encroachment
	Road Right-of-Way (Existing and Proposed)
ing Line	Existing Property Lines
Pavement	— — — — Proposed Right-of-Way Extents











Centre Line
 Edge Line
 Lane Marki
Proposed F

## Southwest Strathcona County Functional Planning Study Township Road 512 (Range Road 231 – Highway 21)

dge Line Ane Marking Line roposed Pavement — — — — Proposed Right-of-Way Extents

Potential Backslope Encroachment

